

https://doverkentmpo.delaware.gov/

Bay Road Pedestrian Path and Walking Trail Study
August 2023

Summary of Findings

- Bay Road pedestrian network is incomplete;
 some adjacent roads also in need of
 improvement
- Pedestrian safety can be greatly improved by making small connections throughout the area
- Most important recommendations within half-mile radius; a few in broader area





A. Bay Road Between Puncheon Run Connector and Transportation Circle (Eastern Side of Road)



The eastern side of Bay Road between the Puncheon Run Connector and Transportation Circle currently contains a shared use path, though it only extends across the frontage of MainStay Suites. To fully connect this section, the path should be extended southward as far as the American Legion Post, and as far north as the intersection with Transportation Circle. The path could then be connected to the other amenities recommended through this study, allowing for complete north-to-south access along Bay Road. Given that the path has already started in the right-of-way adjacent to Bay Road, this is the most logical place to continue the route.

The intersection with Stover Boulevard is also a potential location for a crosswalk from one side of Bay Road to the other, though due to the shape of the intersection, it may be more feasible to do this further to the north. The benefits and constraints of a crosswalk at this location would need to be looked into further before such a change is made.





Figure 13 (1): Bay Road in front of the Blue Hen Corporate Center, facing northward.

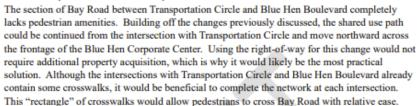
Figure 14 (r): A map depicting the sections of Bay Road (between Puncheon Run Connector and Transportation Circle) in need of increased pedestrian connectivity. The eastern section of the road is highlighted in a gray-tinted polygon.



Figure 15: A rendering of the proposed shared use paths along Bay Road between Puncheon Run Connector and Transportation Circle, eastern side of road. Created using Streetmix.

B. Bay Road Between Transportation Circle and Blue Hen Boulevard (Eastern Side of Road)





It was determined that creating a path through the parking area of the Blue Hen Corporate Center would not be feasible. First, it would be the responsibility of the property owners to create and maintain these amenities, which makes it less likely to occur. In addition, it would not completely remove bicyclists from the path of motor vehicles moving through the parking area. For these reasons, it is not viewed as the most practical solution.



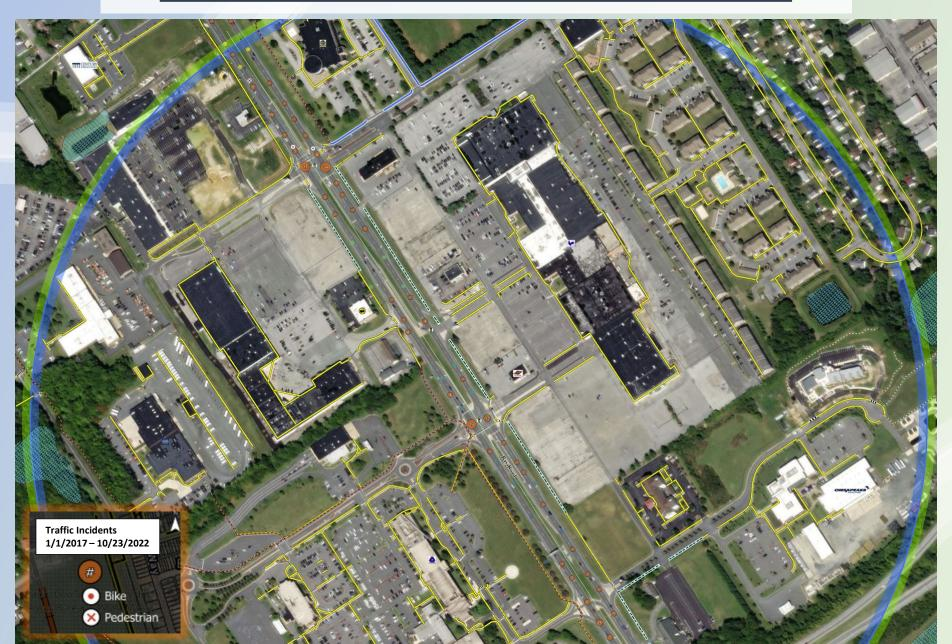
Figure 16 (1): Bay Road in front of Wayback Burgers, facing northward.

Figure 17 (r): A map depicting the sections of Bay Road (between Transportation Circle and Blue Hen Boulevard) in need of increased pedestrian connectivity. The eastern section of the road is highlighted in a gray-tinted polygon.

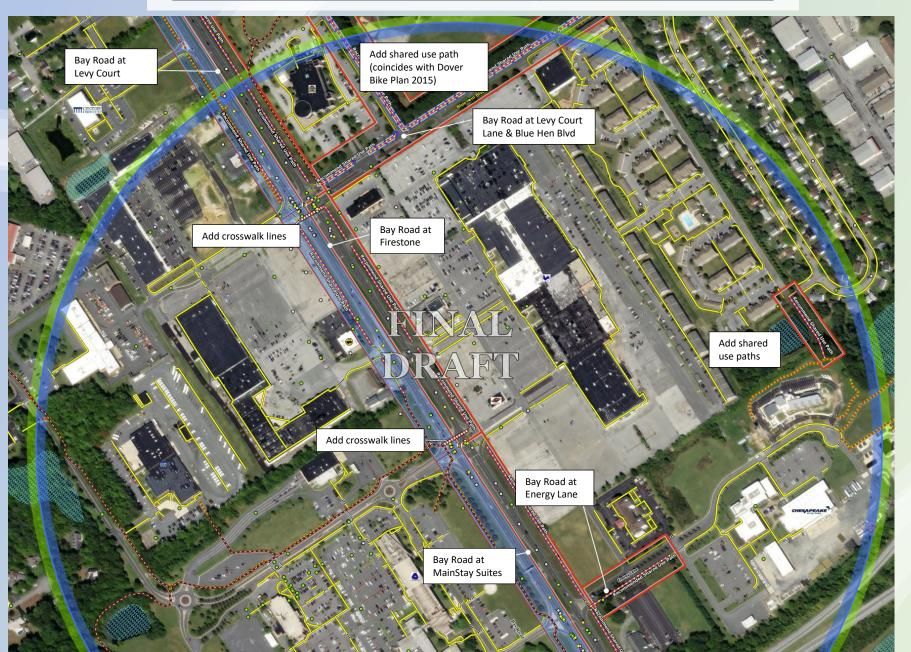


Figure 18: A rendering of the proposed shared use paths along Bay Road between Transportation Circle and Blue Hen Boulevard, eastern side of road. Created using Streetmix.

Crash Data Clusters (2017-2022)



Recommended Improvements



Bay Road in front of Blue Hen Mall (eastern side of road)



Type of Improvement: Shared-use path Benefit: Safer conditions for pedestrians and bicyclists, connectivity

Bay Road in front of Baycourt Plaza (western side of road)



Type of Improvement: Shared-use path Benefit: Safer conditions for pedestrians and bicyclists, connectivity

Bay Road Pedestrian Path and Walking Trail Study

A list of locations along Bay Road in Dover where improvements to the pedestrian network are needed. Includes the type of improvement, the status of the improvement, and the benefits that would result from it.

Connection between Energy Lane and Village at Blue Hen



Type of Improvement: Shared-use path Benefit: Better connectivity

Not Scheduled



Environmental Education Center and Haslet Street



Type of Improvement: Shared-use path Benefit: Better connectivity

Connection between DSWA



Not Scheduled

Blue Hen Boulevard (northern side of road)



Type of Improvement: Shared-use path Benefit: Safer conditions for pedestrians and bicyclists, connectivity

Not Scheduled

Levy Court Lane (eastern side of road)



Type of Improvement: Shared-use path Benefit: Safer conditions for pedestrians, connectivity

Not Scheduled

Bay Road in front of Levy Court offices (eastern side of road)



Type of Improvement: Shared-use path Benefit: Safer conditions for bicyclists (walking trail does not allow bikes)

Not Scheduled

Energy Lane (northern side of road)



Type of Improvement: Sidewalk Benefit: Better connectivity

Bay Road in front of **Homeland Security** (western side of road)



Type of Improvement: Sidewalk, Shared-use path Benefit: Safer conditions for pedestrians and bicyclists, connectivitye

Current Timeline

- PAC presentation August 10
- TAC presentation August 15
- MPO Council presentation September 6
- Other presentations TBD



Questions?

Send us an email:

james.galvin@doverkentmpo.org malcolm.jacob@doverkentmpo.org

Thank you!